### landscape architect:

TMTLA Associates 5011 Southpark Drive, Suite 200 Durham, North Carolina 27713 p: (919) 484-8880 f: (919) 484-8881 robin@tmtla.com

### owner:

DRB Group 3000 RDU Center Dr, Suite 202 Morrisville, NC 27560 Jeff Burrous bareno@drbgroup.com

### NOTES

 No entry feature may be located in or overhang any public right-of-way except as permitted and erected by the NC. Dept. of Transportation. No entry feature shall be located in such a manner as to create a visual obstruction for traffic or otherwise create a traffic hazard.

# Blake Pond

**Entry Monuments** 

912 Sheriff Johnson Rd Lillington, NC 27546 Harnett County

PIN: 0680-38-7921.000; 0681-40-4252.000



SUBMITTALS
FIRST SUBMITTAL \_\_\_\_\_\_10/05/23

Entry monument locations

### SHEET INDEX

COVER SHEET	
SIGN LOCATION PLANS	S-1
SIGN ELEVATIONS	S-2
LANDSCAPE PLANS	S-3
NOTES & DETAILS	S-4
SIGN 'A' DETAILS	S-5
SIGN PANEL DETAILS	c č

LOCATION MAP SCALE: 1"=1500'



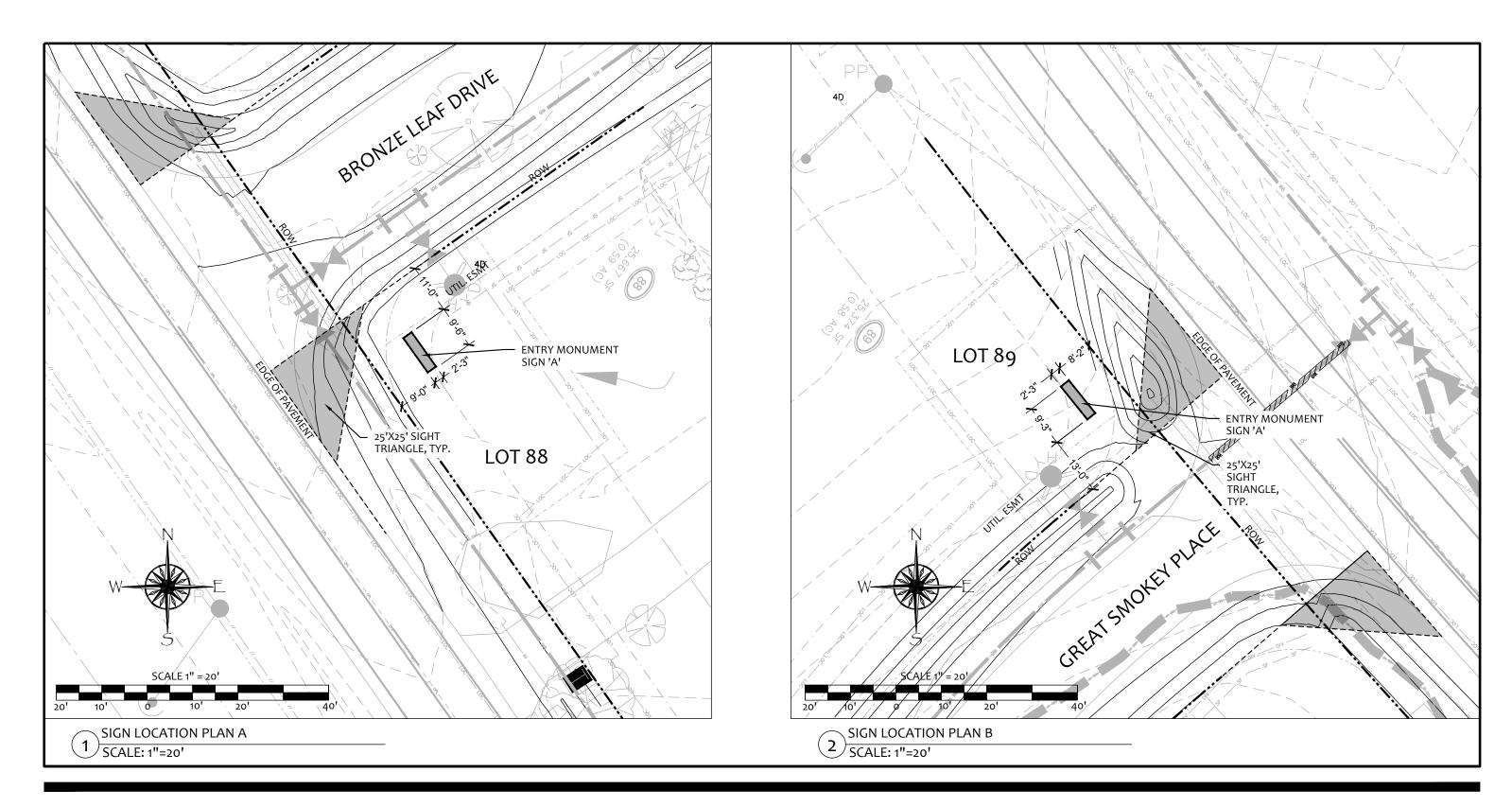
5011 SOUTHPARK DRIVE, STE.200-DURHAM, NC 27713 p: (919) 484-8880 e: info@tmtla.com

10/05/2023 Proj #: 22177

# **Blake Pond**

COVER SHEET 912 Sheriff Johnson Road Lillington, Harnett Co, NC, 27546







10/05/2023 Proj #: 22177

# **Blake Pond**

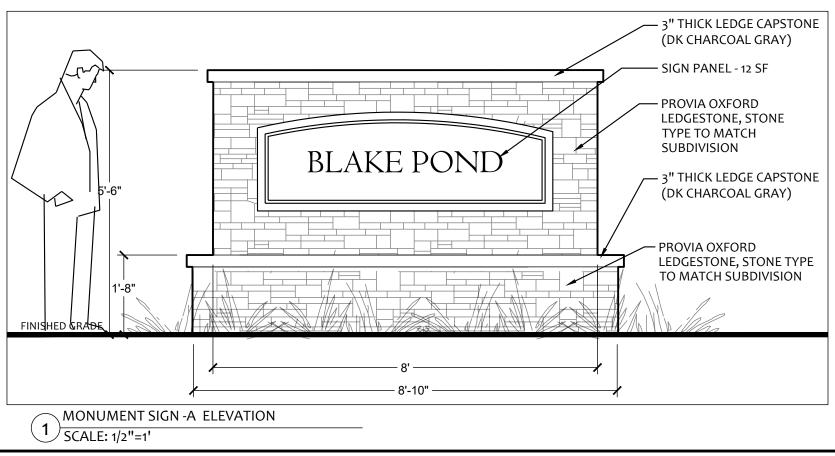
SIGN LOCATION PLANS 912 Sheriff Johnson Road Lillington, Harnett Co, NC, 27546



DRB Group 3000 RDU Center Dr, Suite 202 Morrisville, NC 27560 Kerry Buckner: kbuckner@drbgroup.com

**S-1** 







p: (919) 484-8880 e: info@tmtla.com

10/05/2023 Proj #: 22177

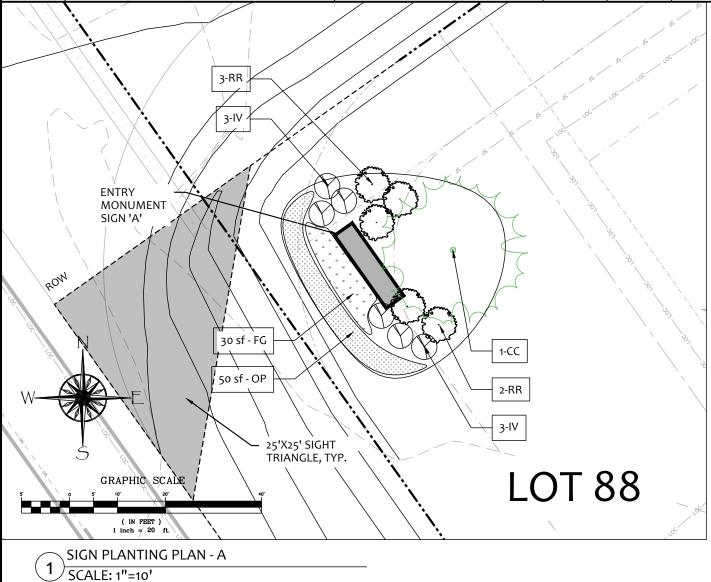
# **Blake Pond**

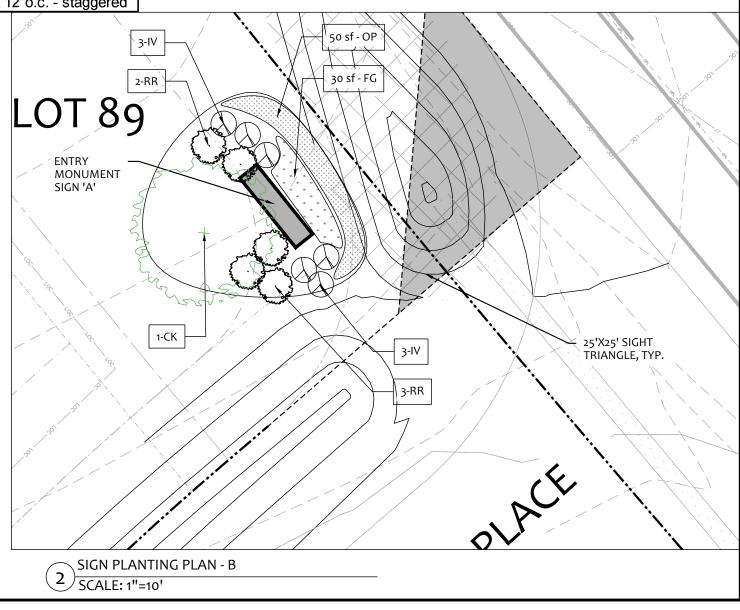
SIGN DETAILS 912 Sheriff Johnson Road Lillington, Harnett Co, NC, 27546



### PLANT LIST - Blakes Pond **KEY BOTANICAL NAME COMMON NAME ROOT** QTY. **COMMENTS** SIZE CK 8' B&B Cornus kousa Kousa Dogwood multi-stem specimen Cercis canadensis Eastern Redbud B&B specimen 10 Rosa x 'Radtko' Double Knock Out Shrub Rose 6" Cont. red shrub rose llex vomitoria Dwarf Yaupon Holly 24" 12 Cont. Ophiopogon planiscapus 'Ebknizam' Ebony Knight Mondo Grass Cont. 10" 100 sf plant 12"o.c. - staggered Festuca glauca 'Elijah Blue' 10" 60 sf Elijah Blue Fescue plant 12"o.c. - staggered Cont.

# SEE SHEET S-4 FOR LANDSCAPE NOTES AND PLANTING DETAILS







5011 SOUTHPARK DRIVE, STE.200-DURHAM, NC 27713 p: (919) 484-8880 e: info@tmtla.com

10/05/2023 Proj #: 22177

## **Blake Pond**

SIGN LANDSCAPE PLANS 912 Sheriff Johnson Road Lillington, Harnett Co, NC, 27546

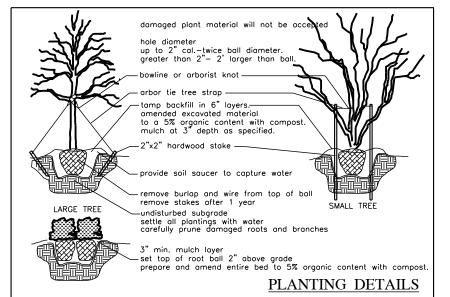


DRB Group 3000 RDU Center Dr, Suite 202 Morrisville, NC 27560 Kerry Buckner: kbuckner@drbgroup.com

**S-3** 

### MONUMENT NOTES:

- ALL REINFORCED MASONRY WORK SHALL COMPLY WITH BUILDING CODE REQUIREMENTS AND SPECIFICATIONS FOR MASONRY STRUCTURES (TMS 402-13/ACI 530-13/ASCE 5-13 & TMS 602-13/ACI 530.1-13/ASCE 6-13A OR LATEST
- 2. ALL CONCRETE WORK SHALL COMPLY WITH THE SPECIFICATIONS FOR STRUCTURAL CONCRETE FOR BUILDINGS, ACI-301 AND THE BUILDING CODE REQUIREMENTS FOR STRUCTURAL CONCRETE, ACI-318 (EDITIONS IN FORCE).
- ALL WORK AND MATERIALS SHALL COMPLY WITH APPLICABLE STATE, LOCAL, NATIONAL CODES (INCLUDING OSHA) AND COMPLIANT WITH THE LATEST EDITION OF THE NATIONAL ELECTRICAL CODE.
- BASE MAP INFORMATION PROVIDED BY THE OWNER, LOCATIONS ARE APPROXIMATE AND SHALL BE FIELD VERIFIED.
- OBTAIN ALL REQUIRED PERMITS BEFORE STARTING CONSTRUCTION.
- CALL UTILITY LOCATOR SERVICE PRIOR TO ANY CONSTRUCTION ON THIS SITE. CONTRACTOR SHALL BE RESPONSIBLE FOR ANY DAMAGE DURING CONSTRUCTION.
- CONTRACTOR SHALL BE RESPONSIBLE TO DETERMINE THE LOCATION OF BOTH PUBLIC AND PRIVATE UNDERGROUND UTILITIES.
- DO NOT CHANGE THE DESIGN WITHOUT APPROVAL FROM THE LANDSCAPE ARCHITECT OR THE OWNER.
- MASONRY GROUT SHALL REACH A MINIMUM COMPRESSIVE STRENGTH OF 3,000 PSI AT 28 DAYS.
- TYPE OF MORTAR SHALL BE 'S' AND MORTAR SHALL REACH A MINIMUM COMPRESSIVE STRENGTH OF 1,800 PSI AT 28
- 11. YIELD STRENGTH OF REINFORCEMENT STEEL, Fy=60ksi.
- 12. CMU ARRANGEMENT TO ACHIEVE DIMENSIONS IS THE RESPONSIBILITY OF THE CONTRACTOR.
- 13. FOUNDATION SOIL BEARING CAPACITY SHALL BE A MINIMUM 2000 PSF BEARING CAPACITY AND SHALL BE VERIFIED BY A QUALIFIED GEOTECHNICAL ENGINEER.
- 14. IF THERE ARE ANY CHANGES IN THE ENTRANCE MONUMENT WALL AND COLUMN, SOIL PROPERTIES, DESIGN DIMENSIONS, OR IF THE DESIGNS ARE INACCURATE, CONTACT TMTLA ASSOCIATES IMMEDIATELY FOR REVIEW OF THE DESIGN CHANGES.
- 15. SEE SECTION DETAILS FOR REINFORCEMENT SCHEDULE AND ADDITIONAL DIMENSIONS.
- 16. ALL HARDWARE SHALL HAVE A FINISH AS APPROVED BY OWNER.
- 17. SOIL BACKFILL SHOULD NOT BE PLACED AGAINST THE ENTRY MONUMENT COLUMNS.
- 18. EXCAVATION FOR FOOTING WILL HAVE ALL LOOSE MATERIAL REMOVED. CONCRETE TO BE POURED TO EXTENTS OF THE EXCAVATION UP TO VIRGIN SOIL TO ACHIEVE HORIZONTAL BEARING PRESSURES.
- 19. SIGN SHALL NOT ENCROACH OR OVERHANG INTO THE RIGHT-OF-WAY OR SIGHT TRIANGLE.
- 20. CONTRACTOR TO COORDINATE VENEER SELECTION W/ OWNER PRIOR TO ORDERING MATERIALS.
- 21. FINAL DESIGN/CONSTRUCTION OF SIGN PANEL SHALL BE VERIFIED BY THE OWNER PRIOR TO ORDERING MATERIALS.



### GENERAL PLANTING NOTES

- INSTALLATION OF TOTAL QUANTITIES AS SHOWN ON THE PLANTING PLAN SHALL BE THE
- RESPONSIBILITY OF THE PLANTING CONTRACTOR.
  ALL TREES, SHRUBS, AND BEDDING PLANTS SHALL CONFORM TO THE ACCEPTED STANDARDS ESTABLISHED BY THE AMERICAN ASSOCIATION OF NURSERYMEN.
- ALL PLANTINGS AND SAUCERS SHALL BE SOAKED WITH WATER AND MULCHED IMMEDIATELY FOLLOWING INSTALLATION.

- SET TOP OF TREE ROOT BALL 3" ABOVE GRADE, SHRUBS 2" ABOVE GRADE.
  THE SIZE OF ALL ROOT BALLS SHALL CONFORM TO AAN STANDARDS.
  FERTILIZE ALL PLANTS WITH AGRIFORM FERTILIZER TABLETS OR EQUAL APPLIED
  AT MANUFACTURERS RECOMMENDED RATE PER SOIL TEST REPORT.
- GUYING AND STAKING, IF NECESSARY, SHALL BE REMOVED AFTER ONE GROWING SEASON.
  ALL ROOT BALLS REMOVED FROM CONTAINERS SHALL BE SCARIFIED PRIOR TO BACKFILLING.
  ALL TREES HAVE BEEN LOCATED WITH RESPECT TO PROPOSED OR EXISTING FACILITIES
- AND STRUCTURES, VERIFY ANY FIELD ADJUST WITH OWNER OR AGENT. REPORT ANY DESCREPANCIES TO THE PROJECT OWNER OR AGENT
- SUBSTITUTIONS OR ALTERATIONS SHALL NOT BE MADE WITHOUT PRIOR WRITTEN NOTIFICATION BY THE OWNER OR GOVERNORING AUTHORITY.
- 12. IF ADVERSE PLANTING CONDITION EXIST, REPORT ISSUES TO PROJECT OWNER OR AGENT.
- 13. ALL NEWLY INSTALLED TREES, SHRUBS AND BEDDING PLANTS SHALL BE GUARANTEED FOR ONE YEAR.

### LANDSCAPE NOTES:

- 1. Landscaping shall be installed and maintained in accordance with the Lillington development code.
- All construction shall be in conformance with county, state and federal code and shall comply with North Carolina state building code, 2015 edition. Notify owner and design engineer of any discrepancies.
- Contractor shall be responsible for attaining all required
- Call utility locator service prior to any disturbance on this site. Contractor shall be responsible for confirmation of public and private utilities within the area of work.
- Do not change the design without approval from the the Owner and/or code compliance authority.
- 6. All exposed soils with in limits of disturbance shall be stabilized per sediment and erosion control requirements and permanently established with vegetative cover upon
- 7. Planting soil shall consist of native topsoil or imported eqv at a minimum depth of 8", fertilized/limed per soil test report recommendations for woody landscape plants.
- Planting soil shall exhibit no debris or rock greater than 1 inch.
- 9. All turf and landscape areas shall be finely graded and exhibit positive drainage.
- 10. For turf areas, sod type and/or permanent seed mix shall be approved by Owner prior to placement
- 11. Sod all areas at the entrance. Sod area subject to adjustment. Permanently seed margins or areas not intended for Sod.
- 12. All landscape beds shall be mulched to a 3" depth with uniform double or triple shredded hardwood mulch that exhibits no large chunks, debris, rock or trash.
- 13. Plant materials are subject to inspection by the Owner or Owner's Representative for approval to satisfy quality, quantity and size requirements as listed in the specifications.

- 1. No entry feature may be located in or overhang any public right-of-way except as permitted and erected by the NC. Dept. of Transportation. No entry feature shall be located in such a manner as to create a visual obstruction for traffic or otherwise create a traffic hazard.
- Sign shall not negatively impact surrounding neighborhoods and ad
   Base map provided by Owner and locations should be field verified.



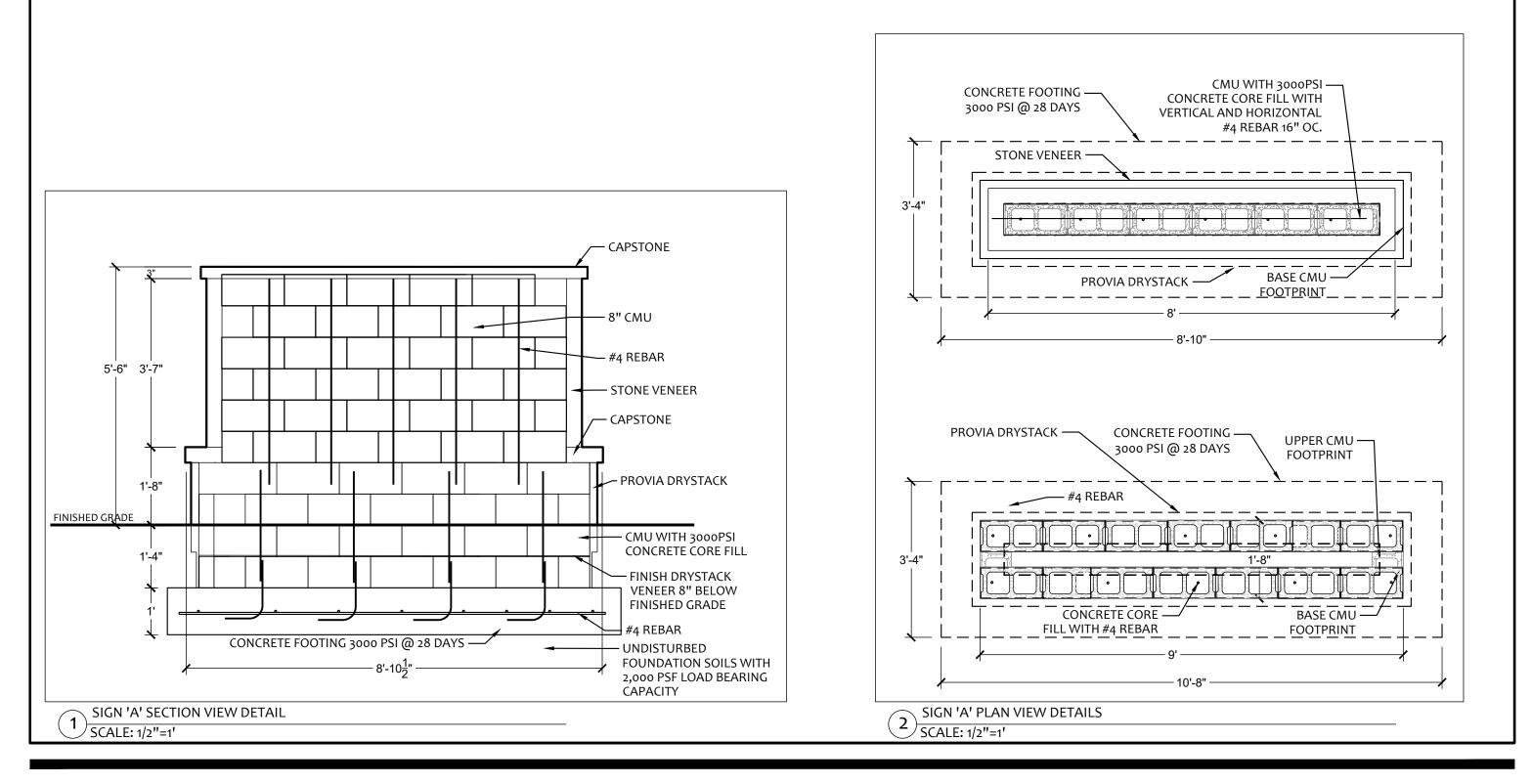
SOLI SOLITHPARK DRIVE STE 200-DURHAM NC 27713 p: (919) 484-8880 e: info@tmtla.com

10/05/2023 Proj #: 22177

### Blake Pond

**NOTES & DETAILS** 912 Sheriff Johnson Road Lillington, Harnett Co, NC, 27546







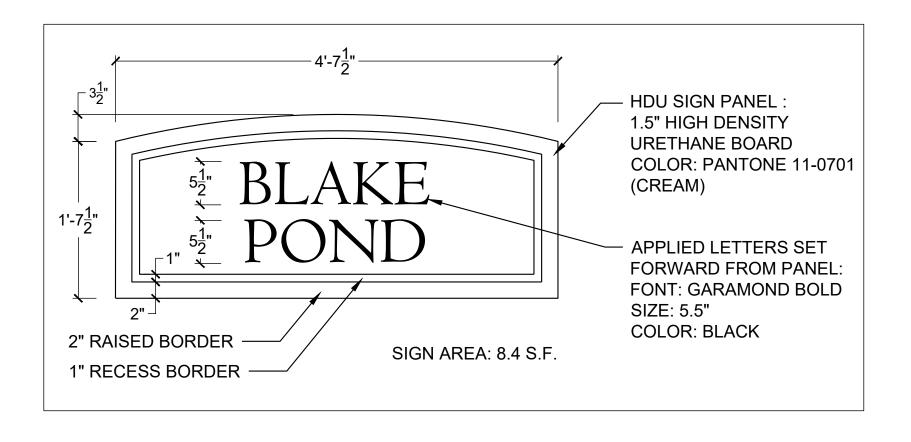
5011 SOUTHPARK DRIVE, STE.200-DURHAM, NC 27713 p: (919) 484-8880 e: info@tmtla.com

10/05/2023 Proj #: 22177

# **Blake Pond**

SIGN 'A' DETAILS 912 Sheriff Johnson Road Lillington, Harnett Co, NC, 27546





SIGN PANEL DETAILS
SCALE: 1"=1'



p: (919) 484-8880 e: info@tmtla.com

10/05/2023 Proj #: 22177

# Blake Pond

SIGN PANEL DETAILS 912 Sheriff Johnson Road Lillington, Harnett Co, NC, 27546

