

Dream Finders Homes-Carolinas 2919 Breezewood Avenue Suite 400 Fayetteville, NC 28303

06/19/2024

Attention : Blake Dickerhoff Chris Adams

RE: Daily Field Report for 06/17/2024

Lot 597 Colonies at Lexington (CMT) Cameron, NC

Building & Earth Project No: RD240414

Ladies and Gentlemen:

On this date, representative(s) of Building & Earth were present to perform construction material testing services at this project site. Our testing and observations for this date include the following:

FO-1: Field Observations made on this date.

Foundation Inspection

Passed

Project Management Review

Passed

ST-1: In place field density testing was performed for Finished Subgrade Soils -Building. The field density testing was performed in general accordance with ASTMD6938, using values from the laboratory proctors. One(1) in-place field density test was performed on this date. The testing results indicate that in-place compaction and moisture content at the location and depth tested meet or exceed the specified requirements outlined in the project plans and specifications. For additional details of our testing, please refer to the attached Field Density Test Report.

Closing

The testing and observations identified above have been reviewed by our project manager. If you have questions regarding this information, please do not hesitate to contact us.

Respectfully Submitted, Building & Earth Sciences, LLP

Enclosures: FO-1, ST-1



610 Spring Branch Road Dunn, NC 28334 Phone 910-292-2085 Fax 910-292-2192 www.BuildingandEarth.com

Reviewed By

Page 1 of 7



Lot 597 Colonies at Lexington (CMT) Project Name: Project Number: RD240414 Cameron, NC

Placement#: FO-1 Client Name: **Dream Finders Homes-Carolinas**

Technician: Contractor: **Dream Finders Homes-Carolinas Ethan Bray**

DCP Monitoring:

Foundation Inspection

Passed

We arrived onsite to evaluate the building pad area for this residential lot. We understand the residence has been designed to be supported on a monolithic slab foundation. Upon arrival, the contractor had not finished excavating the footings. Our evaluation as documented in this report includes:

- 1) A visual description of the residential lot
- 2) Comments on any improvements that hat affect the foundations of the residence
- 3) Hand rod probing of the footing excavations
- 4) Performing Dynamic Cone Penetration (DCP) tests at representative locations
- 5) Soil Density tests on fill, if applicable.

Visual Description of the Lot:

The lot is relatively flat. Building locations are referenced from the street looking at the front of the residence. Maximum relief across the lot is approximately 0 feet. Surface water runoff appears to drain front of lot towards street.

Comments on Improvements:

The site has been undercut to remove excessive organic soils. It appears that 6 inches of topsoil has been removed from the building pad area.

Structural fill has been placed at the site to level the building pad.

Measurements:

1) How far is the nearest slope from the edge of the foundation? 15 ft

Future Footing Tests

Hand Rod Probing: Our representative performed hand rod probing of the surface of the building pad. Hand rod probing of the bearing material generally showed an average penetration of approximately 2-4 inches.

DCP Testing: Our representative performed Dynamic Cone Penetration (DCP) testing in general accordance with ASTM STP-399 at four representative locations to a depth of 36 inches. Our representative did not observe water within the DCP boreholes as noted below.

The following information provides the results of our hand auger borings and DCP testing:

Test 1: [Front Right Corner]

```
-- Depth----"N"-----Soil Color---USCS------
--- FSG ---- 15+ ---- Tan -- SC ------
--- -1' ----- 15+---- Reddish Gray/ Tan ---- SC/CL ------
--- -2' ----- 15+ ----- Grayish Brown ---- SC/CL -----
--- -3' ----- 14----- Grayish Brown---- SC/CL -----
```

Test 2: [Front Left Corner]

Rachael Heath Reviewed By



Project Name: Lot 597 Colonies at Lexington (CMT)

Cameron, NC

Project Number: RD240414

Placement#:

Client Name: **Dream Finders Homes-Carolinas**

FO-1

Contractor: **Dream Finders Homes-Carolinas**

Technician: Ethan Bray

Monitoring: **DCP**

```
-- Depth----"N"-----Soil Color---USCS------
--- FSG ---- 15+ ---- Tan -- SC------
--- -1' ----- 15+ ---- Tan ---- SC------
--- -2' ----- 15+ ---- Grayish Brown ----- SC/CL -----
--- -3' ----- 11 ----- Grayish Brown ----- SC/CL -----
Test 3: [Back Left Corner]
-- Depth----"N"-----Soil Color---USCS------
--- FSG ---- 15+ ---- Tan -- SC ------
--- -1' ---- 10 ---- Tan ---- SC -----
--- -2' ---- 12 ----- Grayish Brown----- SC/CL -----
--- -3' ---- 15+ ----- Grayish Brown----- SC/CL -----
Test 4: [Back Right Corner]
-- Depth----"N"-----Soil Color---USCS------
--- ESG ---- 14---- Tan -- SC ------
--- -1' ----- 8----- Red/Gray ---- SC/CL ------
--- -2' ----- 15+----- Grayish Brown----- SC/CL -----
--- -3' ----- 15+----- Gravish Brown----- SC/CL -----
```

Soil Density Testing:

Soil density testing was performed using the sand cone method of compaction in general accordance with ASTM D1556. The results of our tests are attached as ST-1.

Results:

Based on our observations and test results, the newly placed fill/existing soils appear to be suitable to provide support for the floor slab and footings, provided the floor slab has a loading of less than 150 pounds per square foot, and the footings have a design bearing capacity of 2,000, or less.

Recommendations:

To minimize the potential for future softening of the bearing materials due to water infiltration, the surface soils should be protected from construction traffic and inclement weather. The construction of the footings and structure should commence without delay. In the event that the subgrade soils become wet, or otherwise compromised from their current condition, should be observed and retested as necessary by Building and Earth Sciences.

We note that our testing was isolated to the upper 3 feet of the soil profile from the finished subgrade elevation as observed on this date. As such, we cannot be aware of any soil or groundwater conditions below this depth that could adversely affect the support of the new construction. If additional information is required, please contact our office.

Rachael Heath



Project Name: Lot 597 Colonies at Lexington (CMT)

Cameron, NC

Project Number: RD240414

Client Name: **Dream Finders Homes-Carolinas**

Placement#: FO-1

Contractor: **Dream Finders Homes-Carolinas**

Technician: Ethan Bray

Monitoring: **DCP**

We are also not aware of any geotechnical work that may have been performed prior to our arrival onsite. If a geotechnical report is available, please forward it to our office for review. If no report is available, our client accepts all liability for long and short term performance of the foundations.

2: Project Management Review

Passed

Our client has authorized Building & Earth Sciences to perform an evaluation of the prepared building pad for this project. We understand that the structure will have a monolithic slab-on-grade floor system that will have foundations and a floor slab that will be supported by the newly placed structural fill soils. It appears that between .5 and 1 foot of structural fill soils have been placed to achieve the desired grades. The intent of our testing was to determine if the newly placed structural fill soils are adequate to provide a bearing capacity of 2,000 psf for the foundations, and have been compacted to 95% to support the floor slab for the new structure.

Our evaluation included hand rod probing, advancing hand auger borings with DCPs and performing a density test on the surface. Based upon our hand rod probing the newly placed soils are firm and resistant to significant penetration. Hand auger borings were then advanced at 4 selected location across the building envelope to determine the consistency of the below grade soils. At 12-inch increments in the hand auger boring, to a depth of 3 feet, Dynamic Cone Penetrometer (DCP) Testing was performed in accordance with ASTM STP-399. With proper evaluation, DCP Testing can be correlated to both bearing capacity and percent compaction. Based upon the results of this testing, the below grade soils that will support the foundations and floor slab are acceptable.

While on site, our representative also performed in place density testing to confirm compaction of the surface soils. Our testing was performed using the sand cone method in general accordance with ASTM D-1556. Our results were compared to an in-field proctor that was performed in general accordance with ASTM D-698. Based upon our tests results, the soils have been properly compacted at the surface.

610 Spring Branch Road Dunn, NC 28334 Phone 910-292-2085 Fax 910-292-2192 www.BuildingandEarth.com

Rachael Heath



Lot 597 Colonies at Lexington (CMT) Project Name:

Cameron, NC


Project Number: RD240414

Client Name: **Dream Finders Homes-Carolinas** Placement#: FO-1

Contractor: **Dream Finders Homes-Carolinas** Technician: **Ethan Bray**

Monitoring: DCP

Photographs





610 Spring Branch Road Dunn, NC 28334 Phone 910-292-2085 Fax 910-292-2192 www.BuildingandEarth.com

Reviewed By

Page 5 of 7



Lot 597 Colonies at Lexington (CMT) Project Name:

Cameron, NC


Project Number: RD240414


Client Name: **Dream Finders Homes-Carolinas** Placement#: FO-1

Contractor: **Dream Finders Homes-Carolinas** Technician: **Ethan Bray**

Monitoring: DCP

Photographs





Reviewed By



ST-1

Test Date: 06/17/2024 Field Technician: Ethan Bray

70-90

Clear

Tests requested by: N/R Results provided to: N/R

Ambient Temperature:

Weather:

Wind Conditions: Calm

Report of Field Density Testing

Lot 597 Colonies at Lexington (CMT) Project Name:

Cameron, NC

Project Number: RD240414 Project Location: Cameron, NC

Client: **Dream Finders Homes-Carolinas** Results Provided To: N/R Contractor: Dream Finders Homes-Carolinas Superintendent: N/R

Test location by technician Notes:

> Elevation by Technician 2

Fill/backfill placed prior to technician arriving

Design & Specification Data

Area ID	Area Description	Depth (ft)	Test Method	% Compaction	Moisture Range	
					Min	Max
FSG-Bldg	Finished Subgrade Soils -Building	0.0 - 2.0	ASTM D-698	95 %	- 10.0	+ 10.0

Laboratory Proctors

Proctor ID	Description of Material	USCS/AASHTO	Maximum Dry Density (pcf)	Optimum Moisture Content (%)
1-point			118.9	13.0%

Density Test Data

· · · · · · · · · · · · · · · · · · ·											
Test	Test #	IDs		Test	Location	! 1)anth !	Elev.	Dry	%	%	Result
	icst "	Area	Proctor	Туре	Location	(in)	(ft)	Density(pcf)	Moisture	Compaction	Result
	1	FSG-Bldg	1-point		Finished Subgrade Soils -Building : Front Left of Lot		FSG	115.6	13.8	97%	PASS

Equipment Used: 28503-Troxler3430 Last Calibration: 00/00/0000

Standard Counts:

Density: 1649 Moisture: 642

610 Spring Branch Road Dunn, NC 28334 Phone 910-292-2085 Fax 910-292-2192 www.BuildingandEarth.com



Page 7 of 7