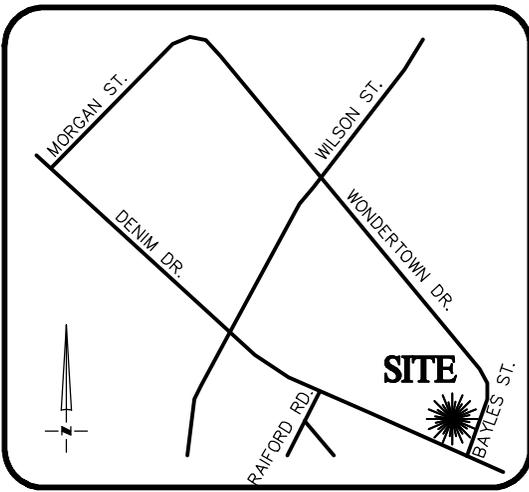


THIS IS TO CERTIFY THAT ON THE 26th DAY OF FEBRUARY 2024 AN ACTUAL SURVEY WAS DONE UNDER MY SUPERVISION OF THE PROPERTY SHOWN HEREON, THIS MAP IS NOT INTENDED TO MEET GS 47-30 RECORDING REQUIREMENTS.



**VICINITY MAP**  
Not To Scale

*Dean Rhoads*

SIGNED \_\_\_\_\_  
DEAN M. RHOADS, PLS (L-4679)

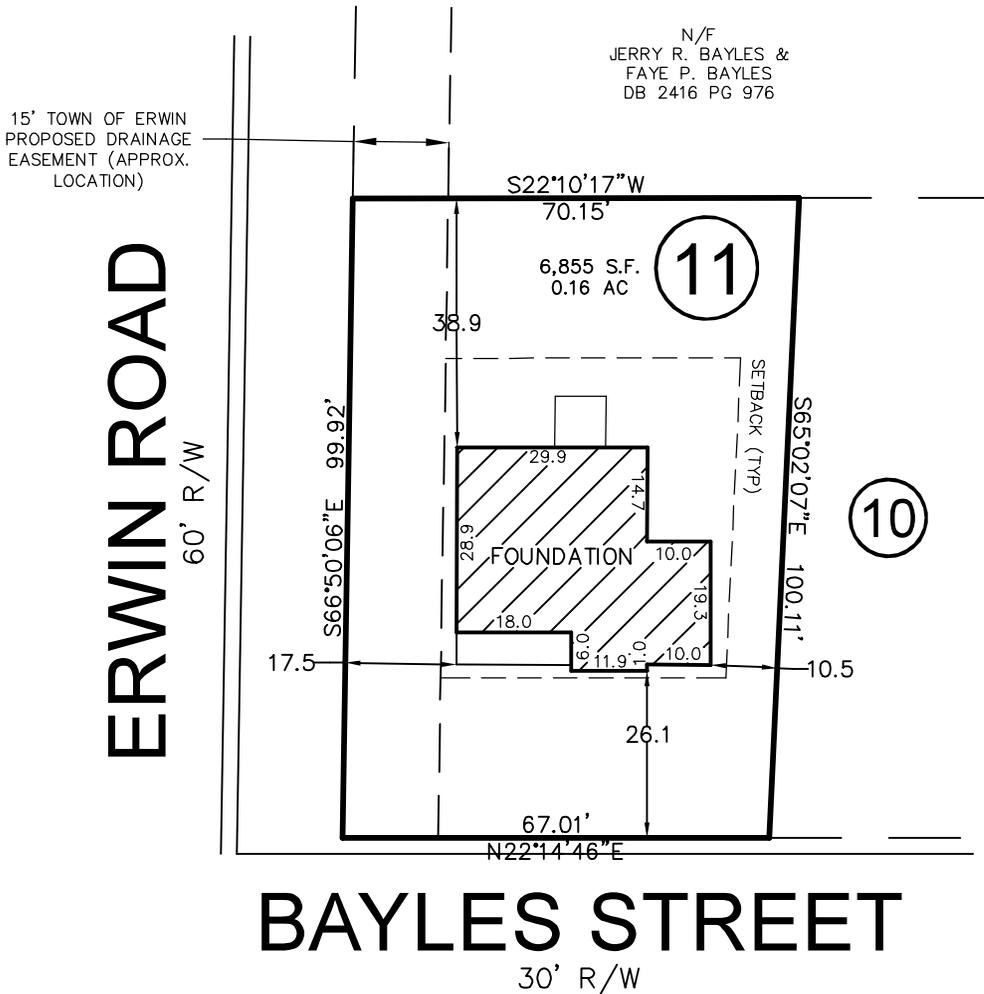
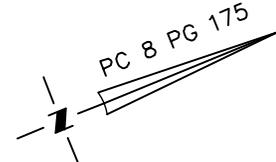
**LEGEND**

- PROPERTY LINE
- - - ADJACENT PROPERTY LINES
- CLOSURE EXCEEDS 1 INCH IN 10,000 FT.
- IPS ● - IRON PIN SET
- EIP ○ - EXISTING IRON PIPE
- CP ○ - COMPUTED POINT
- DB - DEED BOOK
- PB - BOOK OF MAPS/PLAT BOOK
- PG - PAGE
- #101 STREET ADDRESS

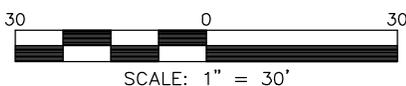


SETBACKS (ZONING - R6):

- FRONT - 25'
- SIDE - 8'
- REAR - 25'



THIS PROPERTY MAY BE SUBJECT TO ANY AND ALL APPLICABLE DEED RESTRICTIONS, EASEMENTS, RIGHT-OF-WAY, UTILITIES AND RESTRICTIVE COVENANTS WHICH MAY BE OF RECORD OR IMPLIED



**RESIDENTIAL  
LAND SERVICES, PLLC.**

1917 Evans Road  
Cary, North Carolina 27513  
Phone (919) 378-9316  
Firm License # P-0873

**FOUNDATION SURVEY**

FOR  
#101 BAYLES STREET  
LOT 11, CHANDLER PLACE SUBDIVISION  
Duke Township, Harnett County, North Carolina

PROPERTY OF: POP HOMES  
PLAT BOOK 2023 PAGE 560 DEED REFERENCE \_\_\_\_\_

DRAWN: JLA | SURVEYED: DTS | CHECKED: JWW | DATE: FEBRUARY 26, 2024